



Tuesday, June 14th , 2022



Nitrate AO

 Levels consistently exceed the maximum contaminant level (MCL) of 10 mg/L

NEBRASKA

Good Life. Great Mission.

DEPT. OF HEALTH AND HUMAN SERVICES

Mr. Mike Holton, Administrator c/o Ms. Courtney Retzlaff, City Clerk City of Plainview 205 W Locust PO Box 757 Plainview, NE 68769

Re: City of Plainview, NE3113902 - Pierce County

Administrative Order – Nitrate Maximum Contaminant Level (MCL) Effective Date: January 14, 2021

Dear Mr. Holton:

The enclosed Administrative Order is issued to the City of Plainview public water supply system. This order is being issued because nitrate levels in your water system consistently exceed the maximum contaminant level (MCL) of 10 mg/L, as established in Section 002.04A of Nebraska's Department of Health and Human Services Regulations Governing Public Water Supply Systems Title 179 NAC 2. Excessive levels of nitrate in drinking water have caused serious illness and sometimes death in infants under the age of six months. The serious illness can develop rapidly in infants. In most cases, health deteriorates over a period of days.

CERTIFIED MAIL

January 12, 2021

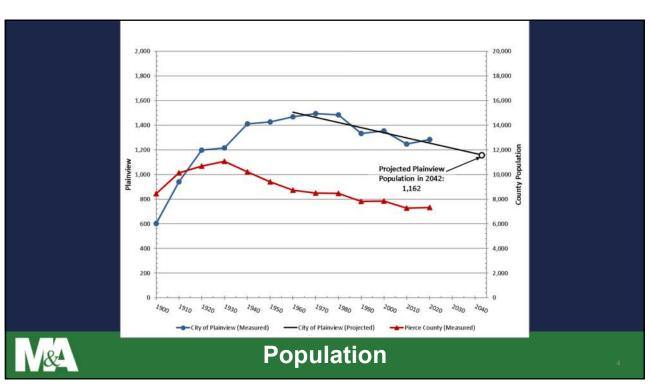


Administrative Order Excerpt

- Step 4: Provide written quarterly reports
- Step 5: Retain services of a registered professional engineer
- 4. Provide written quarterly reports to the Drinking Water Division within ten (10) days of the end of each calendar quarter (i.e. January 10, April 10, July 10, and October 10). These reports must start the first full quarter after this Administrative Order is issued. These reports must be written and must include: 1) documentation that the actions required in conditions 1 through 3 above are being accomplished; and 2) information about the activities which have been taken to return the system to compliance. A report form is attached, please make copies of this report for subsequent quarters.
- The system shall retain the services of a registered professional engineer for the purpose of finding and implementing a viable solution. The following requirements and time frames must be met.
 - Documentation, which certifies that a registered professional engineer has been retained, must be submitted to this office as soon as possible, but no later than April 14, 2021.
 - b. A Preliminary Engineering Report (PER). prepared by a Nebraska registered professional engineer, must be submitted to this office discussing alternative methods and estimated costs for returning the System to compliance with the nitrate MCL. The report must be submitted as soon as possible, but no later than July 14, 2022.
 - c. A Proposed Final Implementation Plan for achieving compliance with the nitrate MCL, prepared by a registered professional engineer, must be submitted to this office for approval as soon as possible, but no later than July 14, 2023. This plan shall include a date for each of the following:



3



Δ

Water System

- 4 Water Supply Wells
- Elevated Water Storage
- Distribution System





5

Distribution System

Comments

- Majority of System is 4" piping
 - Min. New Size should be 6"
- Valving and Fire Hydrant Replacement is priority for City
- Included some FH and Valve replacement with all supply options

Diameter (in.)	Length (ft.)	Length (mile)	Percentage of Total		
2	2,573	0.48	2.95%		
3	100	0.02	0.12%		
4	46,595	8.82	54.18%		
6	30,570	5.79	35.57%		
8	6,188	1.17	7.19%		
TOTAL	86,026	16.28	100%		



6

TABLE 2.1 REGISTERED WELL SUMMARY

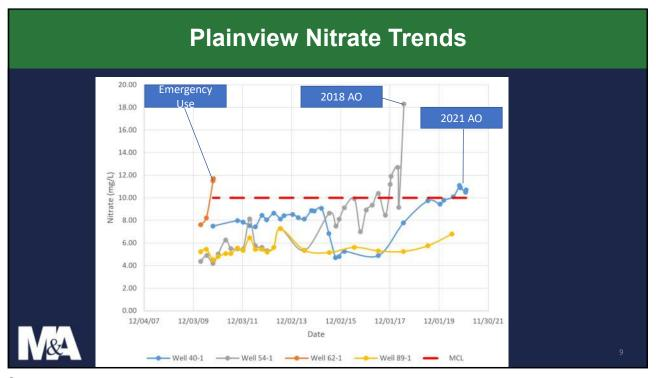
Common Name	Registered Well Designation	Registration No.	Active	Depth (feet)	Year Constructed	Capacity (gpm)	AGE
School Well (Well #1)	#40-1	G-028160	Emergency	140	1940	600 ⁽¹⁾	(82)
Bandshell Well (Well #2)	#54-1	G-028161	Emergency	148	1954	500 ⁽²⁾	(68)
Weisth Well Well #3	#62-1	G-028162	Inactive	162	1962	750 ⁽²⁾	(60)
New Well (Well #4)	#89-1	G-115909	Active	135	1989	530 ⁽¹⁾	(33)

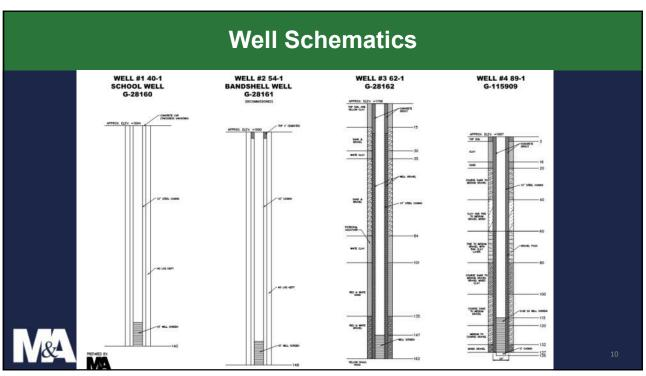
Capacity reported based on most recent well efficiency testing Capacity reported based upon well registration



Registered Well Summary – Plainview, NE







Historical Pumping Data

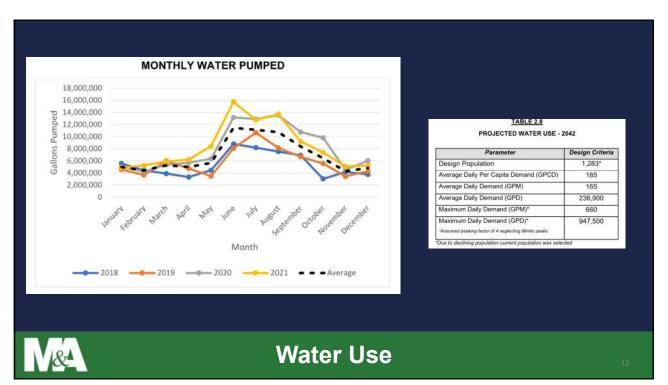
Pumping Year	Annual Pumping (Gallons)	Average Day (GPD)	Average Day (GPM)	Average Day (GPCD)*	Est. Peak Day Gallons**	Est. Peak Day (gpm)
2016	85,939,400	235,450	164	184	941,800	654
2017	102,470,800	280,742	195	219	1,122,968	780
2018	64,003,800	175,353	122	137	701,412	487
2019	69,281,700	189,813	132	148	759,252	527
2020	97,345,900	266,701	185	208	1,066,804	741
2021	99,731,900	273,238	190	213	1,092,952	759
6-yr. Avg.	86,462,300	236,883	165	185	947,531	660

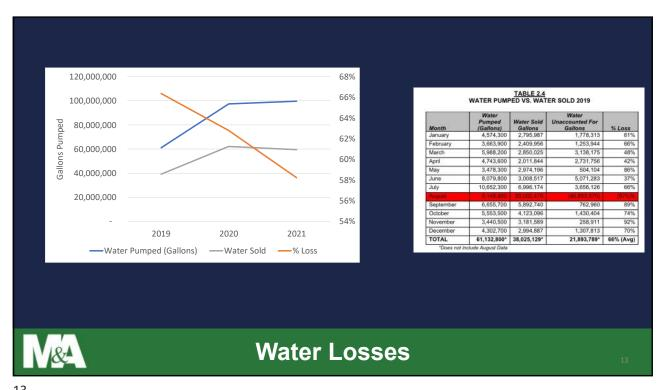
^{*}Calculations based on population of 1,283.

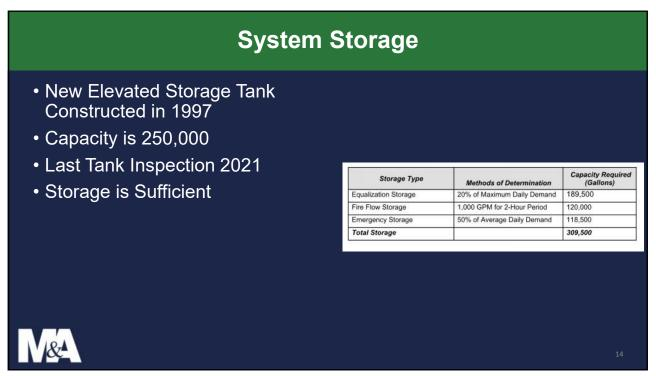
^{**}Peak Day estimated using a peaking factor of 4.



11







Options For Compliance

- Blending
 - One Active Well Below MCL not an option unless drill new well
- Consolidation
 - Plainview Largest Community Around – not Feasible
- New Source
 - Need to Evaluate but surrounded by high nitrate Area
- Well Modification 62-1?


- Treatment Usually Last Resort due to Operation and Maintenance Cost of Treatment
 - Ion Exchange (IX)
 - Reverse Osmosis (RO)
 - Biological (not evaluated)
- POU/POE Devices
 - EPA does not recommend for over 100-125 connections




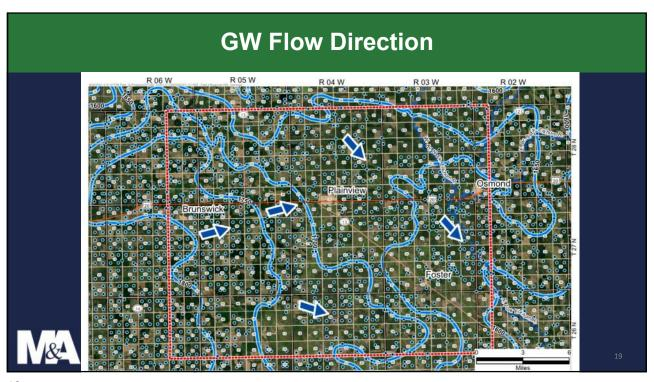
15


15

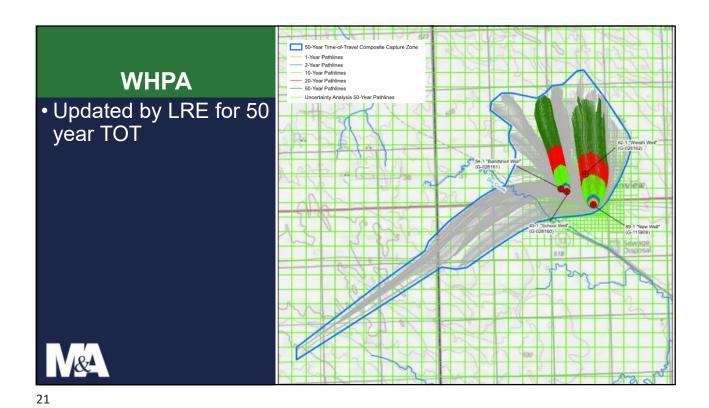
New Source Consideration Regional Study Area







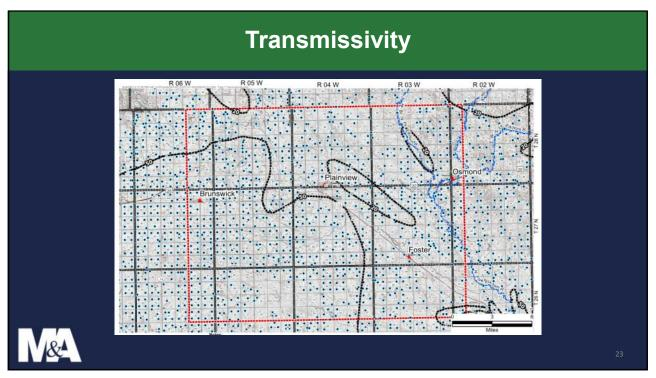


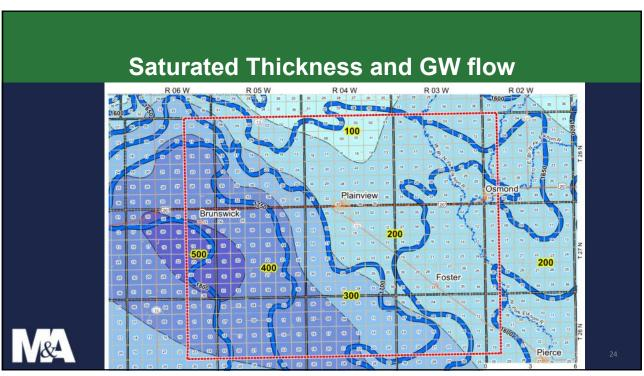


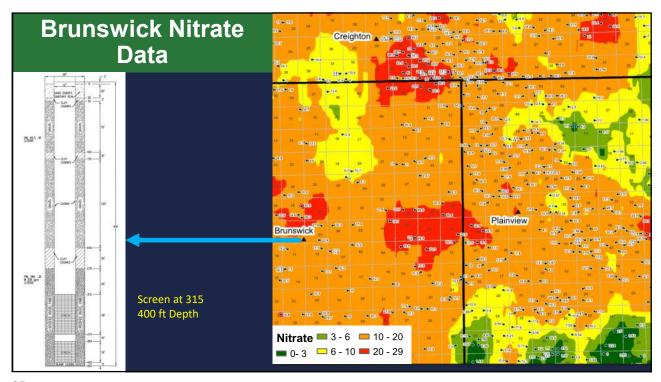
Darker Green less capacity
 White color highest capacity

Brunswick
Plainview
Foster
<

--

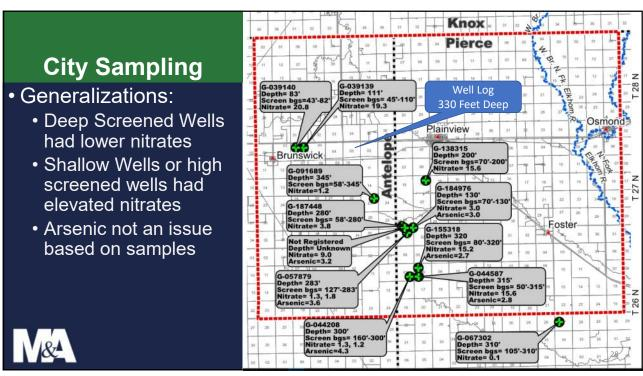


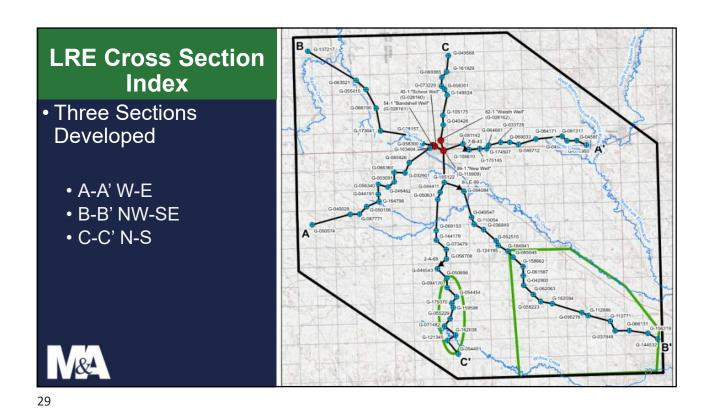


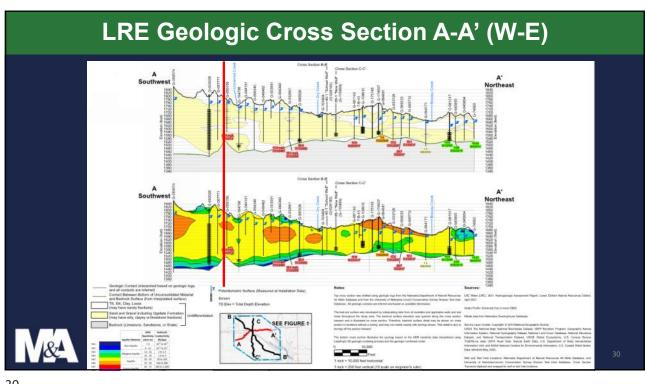


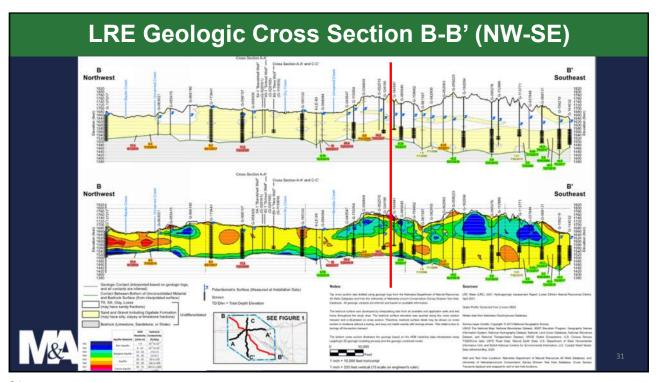


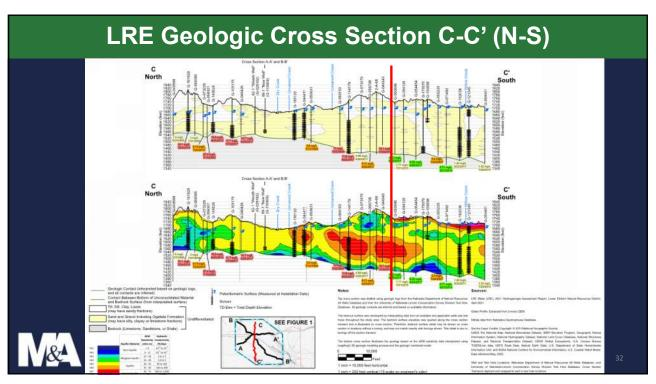
	Well Log 4 Mile Section 3, R5W	s West 7 T27N			
Lithology					
Lithologic Unit	Description	Top (Feet)	Bottom (Feet)	Notes	
Soil	silty, clayey, sandy, brown, sand is very fine	.0	1.0	None	Ground at 1820
Silt	clayey, silty, sandy, dark brown, sand is very fine, soil like below 8 ft	1.0	9.0	None	
Silt	very clayey, moderately sandy, brownish gray, sand is very fine to fine	9.0	15.0	None	
Sand	silty, olive, sand is very fine to fine	15.0	22.0	None	
Clay	slightly sandy, light brown, sand is very fine, grayish brown from 30 to 40 ft, moderately sandy, gray below 40 ft	22.0	45.0	None	
Sand	light gray, sand is very fine to medium, little coarse, very fine to very coarse, trace of fine gravel below 55 ft	45.0	65.0	None	Bottom of well
Sand	gravelly, fine sand to fine gravel, little medium gravel	65.0	80.0	None	330
Sand	gravelly, fine sand to medium gravel, some coarse gravel below 120 ft	80.0	126.0	None	
Silt	moderately clayey, sandy, light gray to olive gray, sand is very fine	126.0	140.0	None	
Sand-sandstone	light gray, sand is very fine, contains rootlets, silty below 183 ft, contains volcanic ash	140.0	195.0	None	
Clay	silty, sandy, slightly calcareous, light olive, sand is very fine, moderately calcareous below 210 ft	195.0	214.0	None	
Silt	moderately clayey, in part very sandy, light gray to light olive gray, sand is very fine	214.0	230.0	None	
Clay	silty, moderately calcareous, light olive gray	230.0	255.0	None	
Sand	in part sandstone, light gray and light olive gray, sand is very fine, lime cemented from 270 to 275 ft and from 310 to 320 ft	255.0	329.0	None	74' Sand?
Caliche	white, very calcareous	329.0	330.0	None	Bottom elevation
Shale	clay, very calcareous, yellow, some gray from 335 to 345 ft	330.0	360.0	None	1490 27

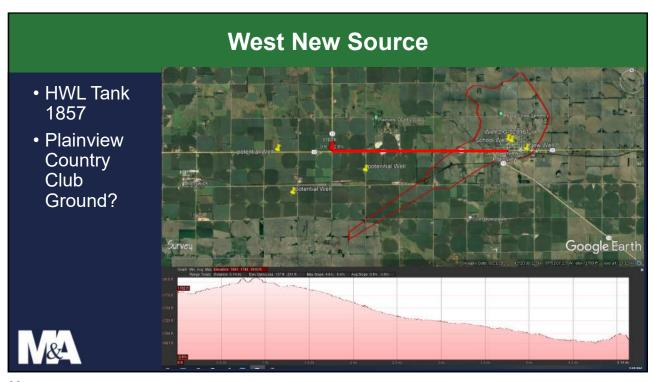


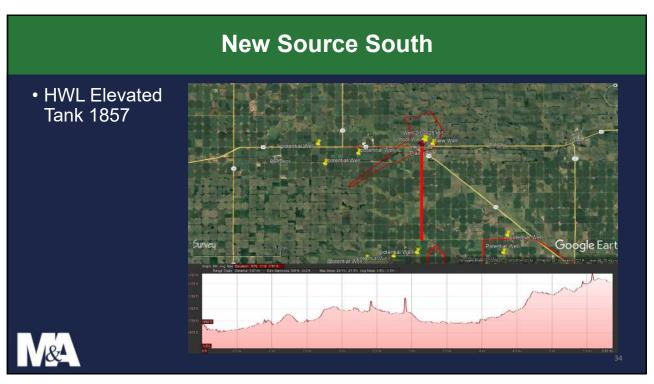


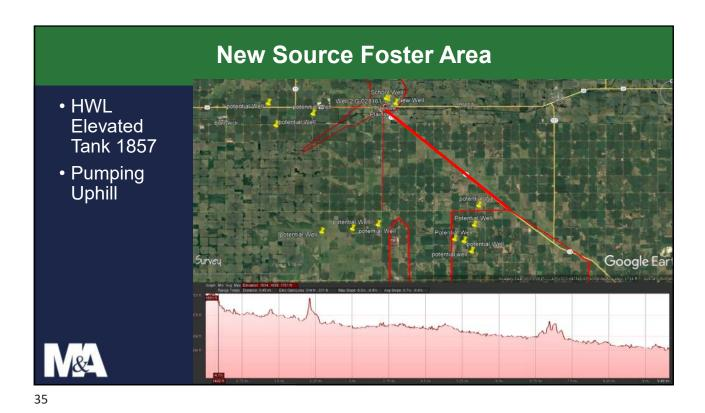










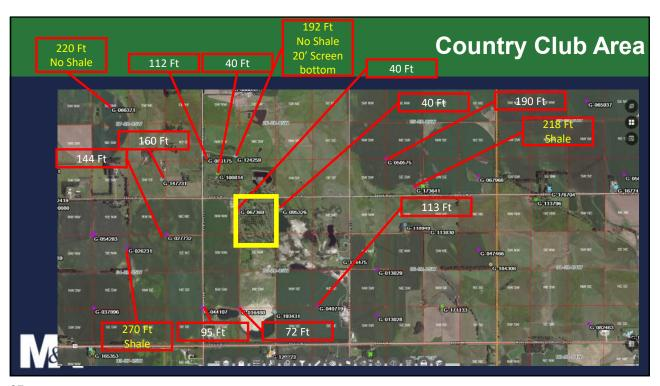


New Source Cost

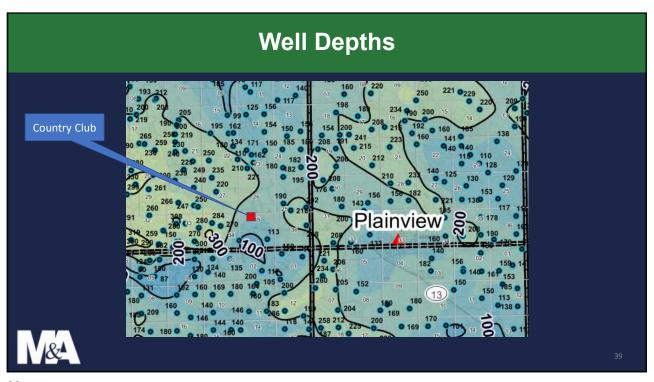
- Capital Cost for new Source 5 miles Piping and Two new Wells
 - \$4,816,00
 - Principal and Interest Payment Assuming No Grants (20 years/2%)
 - \$294,500/year
 - Approximately \$37.12 per user per month at 661 Users
 - No Grant is unlikely more like 50/50
 - Current Monthly User Base Rate = \$32.00/month with \$2.00/1,000 gallons on usage
 - Would put base rate at around \$69.12/user + Usage at 2.25/1000 gallons w/o grant or around \$51 with grants

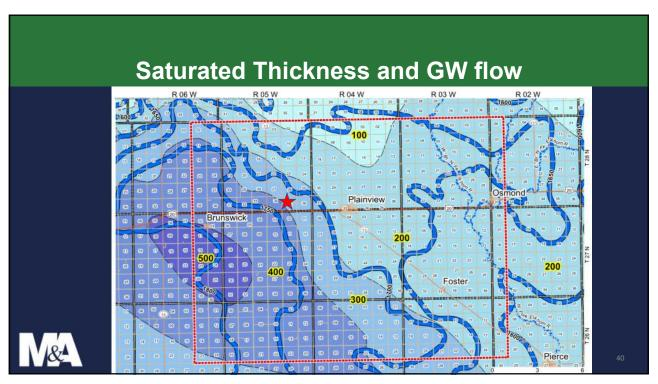


36









Treatment Option

Additional Cost Items

- Need to provide dedicated piping to dedicated treatment site
- Need to address disposal
 - WWTF under Administrative Order for Capacity issues
- Grant Funds are for capital cost but do not cover O&M

Treatment Options

- Ion Exchange
 - Uses brine to regenerate media
- Reverse Osmosis
 - Disposal potential easier
 - Large volume waste



41

41



Treatment Options

- Phased Approach?
- Start with 62-1?
- Add 89-1 if needed in future
- Preference of Location?

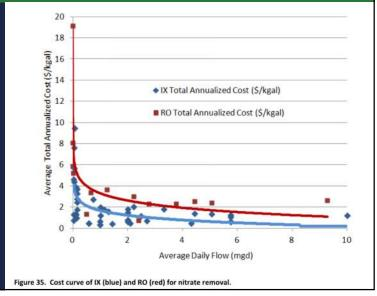




2018 EPA Report

- On average Plainview uses 0.237 MGD.
- Cost do not include lagoons expansion or dedicated transmission line
- RO is more expensive but disposal is key to actual cost





45

Summary Annual Equivalent Cost (AEC)

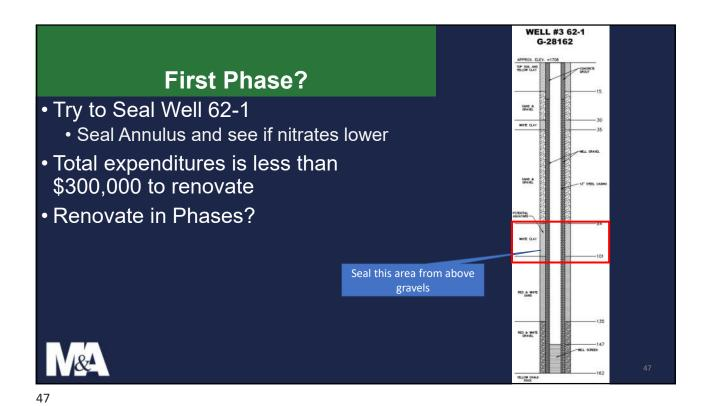
	New Source	RO Both	RO 62-1	IX Both	IX 62-1
Capital	\$4,815,800	\$7,206,760	\$5,669,800	\$7,166,350	\$5,656,275
P&I Payment	\$294,519	\$440,742	\$346,746	\$438,270	\$345,919
O&M	\$13,190	\$255,860	\$183,030	\$231,400	\$178,500
AEC	\$307,709	\$696,602	\$529,776	\$669,670	\$524,419

Based on 20-year term at 2%

LB1014e released today provides for 2.8M in grant funds for RO treatment for Nitrates Applications are Due by September 30, 2022

LB1014e can be used with DWSRF funds which you qualify for 50% loan forgiveness

46



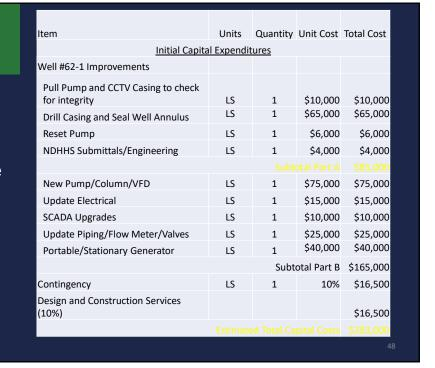
The Plan

Seal Off Upper Layer
 Part A

See if nitrates lower

If "yes" then complete Part B

 Less Expensive New Well



&A

Phased Approach

- In next Year....Possible Steps if not decided tonight
 - Discussion on Application for LB1014e Due 9/30/22
 - Sample and verify nitrate concentration at County Club and Well 62-1
 - Decide if renovate Well 62-1
 - Decide if Proceed Central Treatment or New Source
- Submit Implementation Schedule to NDHHS by no later than July 14, 2023
 - If decision is known, we can provide with PER submission 6/30/22



49

49

Closing Comments

- AO requires you to perform a PER by July 14, 2022 to select the best long-term solution for Plainview
 - Blending
 - Well 62-1 Renovations
 - New Source
 - Consolidation
 - Treatment
- The PER is due to the State by June 30th for reimbursement
 - Guidance on City preference to Finish PER
- We have until July 2023 to submit a final compliance schedule to NDHHS
- Our Goal is to have Council Authorize City Administrator to sign necessary documents and submit to WWAC by June 30th.



50

